City of Anaheim

Pamela Galera





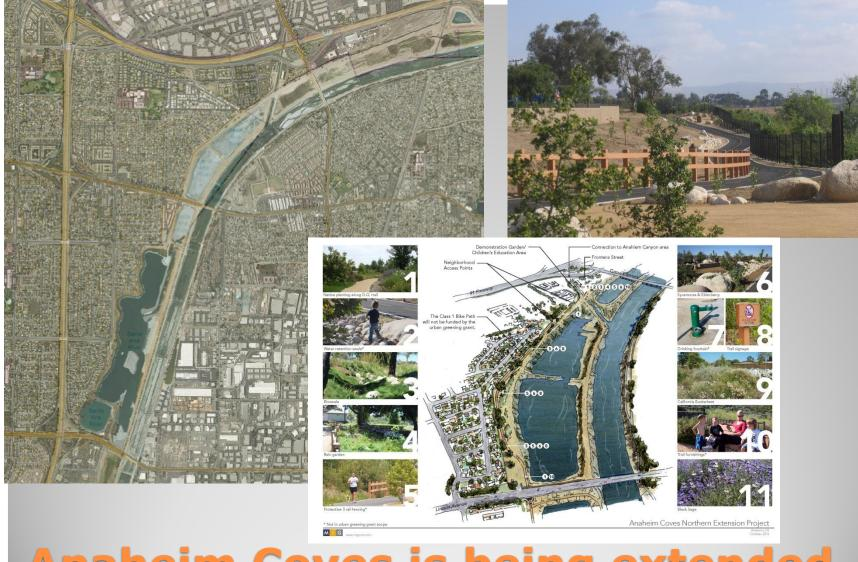
Anaheim OUTDOORS
Connectivity Plan "IT'S YOUR BACKYARD"



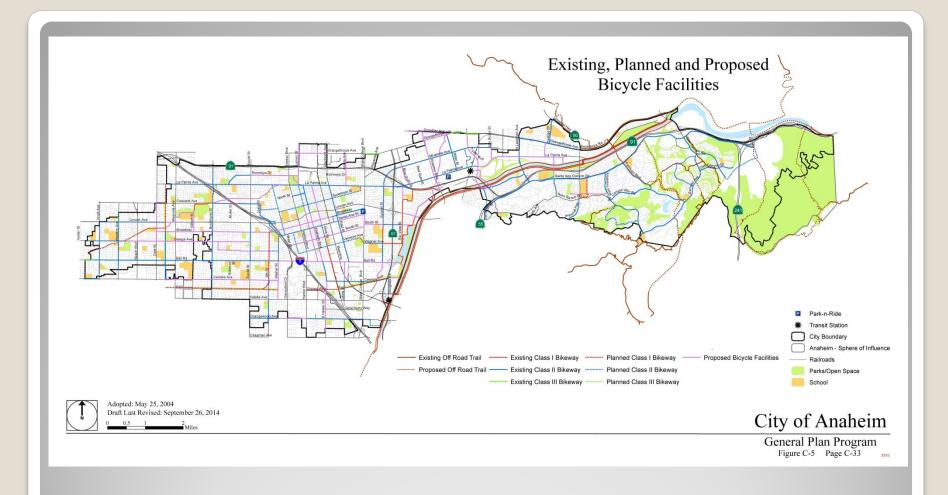




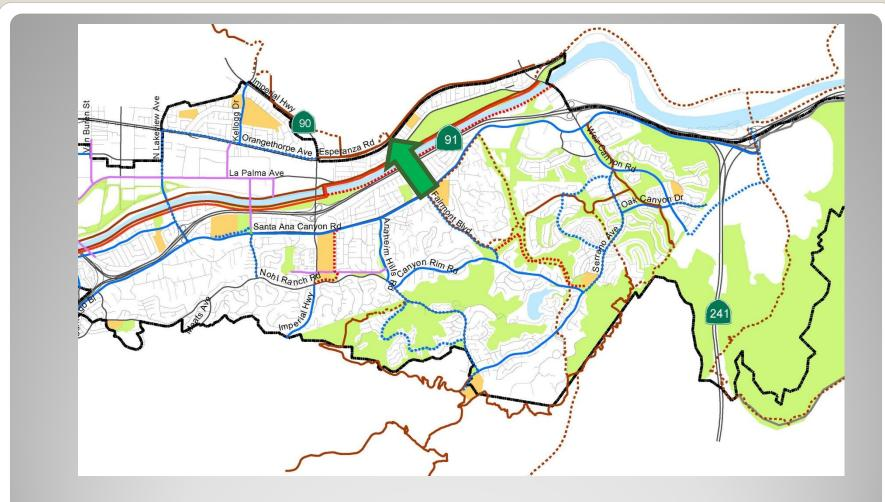
Connectivity Plan is Complete



Anaheim Coves is being extended



The City of Anaheim is Currently Updating the Bicycle Master Plan



Population of East Anaheim needs a connection to the OC Loop

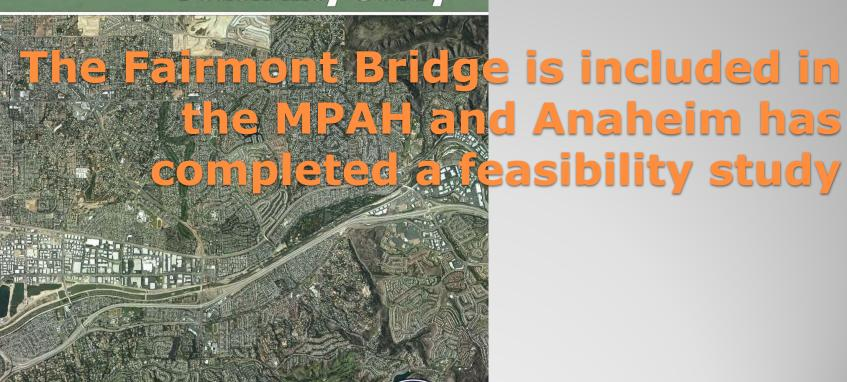


Buffer Zone	# of Residents per Buffer (R)	Daily Existing Bicycle Commuters	Total Daily Existing Adult Cyclists			Daily Child	Non-Commutant	New Adult Cyclists			New Child
			Low Estimate	Moderate Estimate	High Estimate	Cyclists	New Commuters	Low Estimate	Moderate Estimate	High Estimate	Cyclists
0-800 Meters	7291	18	37	2378	3610	73	10	19	1213	1842	38
801-1600 Meters	16676	42	85	5438	8257	167	19	38	2393	3634	74
1601-2400 Meters	21674	55	110	7067	10732	217	9	17	1061	1610	33
Total	45,641	115	232	14,883	22,599	457	38	74	4,667	7,086	145

45,000 residents live in this zone

DECEMBER 2009

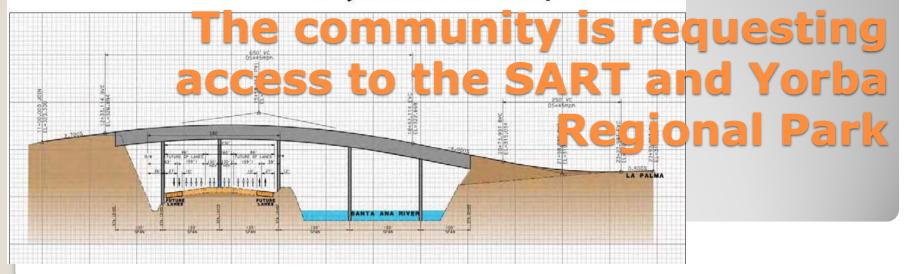




City of Anaheim



Project Alternative Concept 1 – Plan View



Thank you from the City of Anaheim

Pamela Galera, LEED AP, ASLA



Principal Project Planner
Community Services Department | City of Anaheim
Landscape Architect #3969
200 South Anaheim Boulevard | Suite 433
Anaheim, CA 92805
Office+ (714) 765-4463

Fax+ (714) 765-4454

E-mail+ pgalera@Anaheim.net